A narrative of life around the harbor

Prosperous harbor, tranguil bay

And laidback lifestyle are here in Su'ao.

Follow the footprints and travel through time and history. Come here to Su'ao and live an easy, peaceful life.



[Tourist information]

Tourist Service Center, Tourism Bureau, Ministry of Transportation and Communications, Republic of China Yilan Tourism. Tourism Marketing Division, Yilan County Government

Renter Nanfang'ao Tourist Center (03)9953-885 85, Jiangxia Road, Su'ao Township, Yilan County 🔗 Wulaokeng Tourist Center

(03)9952-852 75, Wulaokeng Road, Su'ao Township, Yilan County nter Park Tourist Center 🖓

(03)9502-097 2, Section 2, Qinhe Road, Wujie Township, Yilan County Yilan Tourist Service Center.

(03)9312-152 252, Section 1, Yixing road, Yilan City Plaoxi Hot Spring Tourist Center

(03)9872-403 16, Gongyuan Road, Jiaoxi Township, Yilan County 🔗 Wushi Port Tourist Center.

(03)9789-078 60, Gangqi Road, Toucheng Township, Yilan County Yilan County Hotel Association

Su'ao Town Hall, Yilan County

Yilan County Police Department, Su'ao Branch (03)9962-126 252, Section 1, Zhongshan Road, Su'ao Township, Yilan County

Taiwan Railways Administration Su'ao Station Taiwan Railways Administration Su'ao New Station (03)9961-004 238-1, Section 2, Zhongshan Road, Su'ao Township Yilan County

MTC Bus 0800-053-434 www.mtcbus.com.tw Kamalan Bus (03)9566-198 www.kamalan.com.tw Capital Bus 0800-000-866 www.capita-bus.com.tw Kingbus 0800-010-138 www.kingbus.com.tw (02)2504-6111

Natchan Rera (Uni-Wagon Marine Co. Ltd.) (02)2504-6111 Su'ao Branch, Taipei Veterans General Hospital (03)9905-106 301, Section 1, Subin Road, Su'ao Township, Yilan

24-hour tourist information hotline (available in Chinese, English, Japanese and Korean) 0800-011-765

sued by Su'ao Town Hall

[Su'ao Township]

On the Southeast side of idyllic Yilan sits Su'ao Township. Connected to Dongshan and Wujie Township on the Northwest side, Nan'ao Township on the West and deep blue Pacific Ocean on the East, Su'ao is an important hub in the road network: as the starting point of the Suhua Highway and the North Link Railway and the end of the Taipei-Ilan Highway, Su'ao connects the transportation network from the West coast and the East coast. Su'ao is the relay station between the West and the East side of Taiwan, so there were many shops and hotels in response to the travelers' need in the past.

There are two major fishing ports in Su'ao Township, Su'ao Harbor and Nanfang'ao Fishing Port, which accommodate bulk carriers, navy and several ports for inshore and offshore fisheries. Those who visit Su'ao can experience the harbor life, see the vast oc visit Su'ao Cold Springs Park and bathe in Alishi Cold Springs. religious centers like Nantian Temple and Jinan Temple reunite the community and attract endless tourists and believers. Beautiful landscapes of the mountains and ocean draw people to Wulaokeng Qixing Mountain and Neipi Bay. Historical Baimi Clogs, nostalgic yokan desert and ox-tongue-shaped cakes are there for those who look for souvenirs and local treats. With both natural wonders and cultural heritage, Su'ao is an ideal place to relax, enjoy life and savor the merry and cozy atmosphere.



[Nanfang'ao Mackerel Festival]

Nanfang'ao was the place where the fishing boats in the past took shelter against the South wind. Located to the east of Downtown Su'ao, Nanfang'ao is densely populated and famous. Connected to Su'ao Harbor, Nanfang'ao is the biggest tied island on the east coast of Taiwan. The Kuroshio Current runs through this area, bringing Nanfang'ao a fishing ground with an abundance of migratory fish. Here we can also see the incredible power of the nature. Due to erroin there are headlands, coastal refs, sea cliffs. the nature. Due to erosion, there are headlands, coastal reefs, sea cliffs, sea caves and bays and beaches in the Nanfang'ao area.

Thanks to the Kuroshio Current, Nanfang'ao is the biggest source of mackerel in Taiwan. The only large-scale mackerel market is located at Nanfang'ao Fishing Port. Mackerel is a nutritious fish with high protein but low in fat and calories. Mackerel is a versatile ingredient that caters to market a superscript whe locate to be the start of t modern consumers who keep a healthy diet

Since first celebrated in 1997, Nanfang'ao Mackerel Festival blends fishing culture, fishermen's life and mackerel's ecology into food, music and dance. The program of the festival is full of amazement and wonders; it attracts many tourists to the home of mackerel.



[The cold springs in Su'ao]

Two key factors affect the formation of the cold springs- abundant ground water and a generous volume of carbon dioxide. Su'ao Cold Springs is special thanks to the abundant rainwater in Su'ao and the thick limestone layers and slate layers that contain minerals. In 1928, Japanese troops coincidentally discovered that the spring is refreshing and drinkable. Afterwards, people started to utilize and research on Su'ao Cold Springs. Su'ao Cold Springs is a carbonated spring; its temperature hovers around 21 degree Celsius, while the water is clear, drinkable and suitable for bathing.

Alishi Cold Springs 24°35'48.4"N, 121°50'55.9"E

Su'ao Cold Springs Park 6-4, Lengquan Road, Su'ao Township, Yilan County (03)996-0645 24°35'48.3"N, 121°51'03.6"E

06

09

The two hands that surround the harbor Nanfang'ao Bridge

Nanfang'ao Bridge, completed in 1998, is the only single steel arch bridge in Taiwan and is the first bifurcated single arch bridge in Asia. 140 meters in length and 15 meters in width, the bridge sits across a waterway in the fishing port. Its arch solves the dilemma where larger fishing boats might not be able to pass. Thanks to this solution, Nanfang'ao Fishing Port can keep developing toward the future. Nanfang'ao Fishing Port is now an important shortcut that connects Doufu Cape and the new port on the east side. Nanfang'ao Port also forms a circular network with the harbor road network. The design on the bridge's column- fish, shrimps and crabs-represents the image of Nanfang'ao that is closely related to the ocean. The observation deck commands a great view of the outgoing and incoming fishing boats. The bridge also symbolizes a critical milestone of the development of local fishery in Nanfang'ao.





Natural wonders Doufu Cape

To the east of Nanfang'ao Fishing Port, there is a cape formed by a tied island and a sandbar. Its concave side faces the ocean. The rock on the island resembles tofu (or Doufu in Chinese Pinyin); hence, the cape is named Doufu Cape. Along the path on the coast that extends from the Northwest to the Southeast, there are many facilities for the benefit of the tourists. The bay mouth is the ideal place for the waterfront activities like snorkeling, etc. The steep Bijiashan nearby provides a natural shelter for the fish and, therefore, the water at its bottom becomes a popular place for rock fishing. Doufu Cape opens toward the east, and thus it is an ideal place to watch the sunrise. Apart from the brilliant moment at sunrise, the beautiful sunset glow and the view of returning fishing boats are some of the special features that Doufu Cape has to offer.

East side of Nanfang'ao Fishing Port, Su'ao Township, Yilan County (03)997-3421 24°35'02.8"N, 121°52'16.9"E

14



Waterfowl paradise Wuwei Port

Wuwei Port is located on the Southeast side of Lanyang Plain, adjacent to the Pacific Ocean. Wuwei Port was a functional harbor on the mouth of the serene Xicheng River. However, due to too much sediment along the waterway near the river mouth, the harbor became a coastal swamp. According to "Kavalan Historical Geography" Wuwei Port was named "Masai Port" in the Qing Dynasty. Occupying 102 hectares, Wuwei Port is rife with aquatic animals and plants and is situated on the routes through which migratory birds travel in falls and winters. As a result, in 1993, Wuwei Port was officially established as the first waterfowl conservation in Taiwan and is one of the maior wintering sites for wild neese one of the major wintering sites for wild geese.

[Calm and sunny days]

Climb up higher and see farther away **Seven-Star Peak**

The mountain track toward Seven-Star Peak is 4750 meters in length. The highest point is 230 meters in altitude. The entrance of the path is situated righ next to Su'ao Cold Springs. The name of Seven-Star Peak can date back to at least one century ago. Along the path, the hikers can see a bird's eye view of the capes around Su'ao Bay, the landscape of Lanyang Plain and Wuwei Port and Guishan Island that sits on the vast Pacific Ocean. Sometimes people can even see the Cold Springs Park and the streets in downtown Su'ao.

04

P 🛉


18

21

Blissfully cool and refreshing Dongyue Fountain

The mountain track toward Seven-Star Peak is 4750 meters in length. The highest point is 230 meters in altitude. The entrance of the path is situated right next to Su'a Cold Springs. The name of Seven-Star Peak can date back to at least one century a long the path, the hikers can see a bird's eye view of the capes around Su'ao Bay, indscape of Lanyang Plain and Wuwei Port and Guishan Island that sits on the vast acific Ocean. Sometimes people can even see the Cold Springs Park and the street downtown Su'ao.

19



g Creek is part of the Xincheng River system. From here, the river enters Because of the picturesque view of mountains and river, the place is ulao linquan (Wulaokeng Scenic Area)". The hills in Wulaokeng are ideal es. The tea from Wulaokeng is famous for its aroma and sweetness. If is covered with lush forests and woven by creeks where Taiwan carp, thickhead chub and hairy crabs swim happily. An old saying about g's rocky drums and Ajian Town's pretty gals" was passed down from to generation. The saying describes two special features of the area: for when the water of Wulaokeng Creek hits the rocks, it would sound like ums. For the other, the clear water in the lower stream of the creek and ir in the "Ajian Town" has been nurturing beautiful young women. Since nnual Green Expo takes place from March to May; there, the visitors can nvironmental awareness, nature and ecology, energy, bio-technology and ntal friendliness through playing.
keng Road, Su'ao Township, Yilan County (03)995-2852 P ♦أ 🕅 🕕

Lover's Beach Neipi Bay

24°34'41.8"N, 121°52'11.2"E

named for tea t Wulaok

genera one thin beating the fres 2001, a

75, Wu 24°36'3

16 Neipi bay is located in the area of the Second Fishing Port. The dune embankment separates the port and the Pacific Ocean. Surrounded by mountains and sea, Neipi Bay commands an amazing view and is the best spot to watch the sun rising from the east along with the magnificent, awe-inspiring tides and waves. The bay is covered with pebbles of different sizes and colors. When the sun is bright, the water of the bay sparkles because of the reflection of the sun; it is quite a romantic view. The bay is well hidden and discrete thanks to the terrain. Also, there is a tranquit and signification bay for the bay.

and simplistic atmosphere at the bay. Therefore, many lovers come to the bay for some quiet, romantic quality time. That's where the name, Lover's Bay, came from

Ρ

A panorama of Lanyang Nanfang'ao Observation Deck Nanfang'ao Observation Deck was reconstructed out of an expanded parking lot that surveys a great view of Yilan. Green and lush forests cover the west side of Hutoushan. On the north side the azure water in Neipi Bay sparkles like sapphire. The landscape of Doufu Cape is second-to-none. Guishan Island and Bijlashan are visible too. Surrounded by mountains with only one opening to the ocean, Su'ao Harbor is naturally the perfect location for a harbor. Nanfang'ao overlooks all these fine views and, therefore, is the best spot to enjoy the ocean view in Nanfang'ao

Paotaishan

24°35'38.4"N, 121°51'21.7"E

Ρ

btaishan Scenic Area, 200 meters in altitude, is located beside Suhua hway. In 1889 as the French navies attempted to invade Su'ao, the Q beror decided to build two coastal defense forts and a barracks to fene enemies in the future; from this, Paotaishan got its name. Paotaishan ted on a commanding high point and is a critical military base for coas hse. The old banyan tress on the hill is lush and exuberant, providing es for the travelers. Looking to the East from the hill, one will see a ramic view of Su'ao Bay.

Embraced by the ocean Beibin Park

27, Xuefu Road, Su'ao Township, Yilan County 24°34'37.5"N, 121°52'10.7"E

Decorated with sculptures and located on the outer dike of the Second Fishing Port right next to stunning Neipi Beach, Beibin Park is where nature and art are blended together. With well installed children's playground, pavilions, lookout points, benches and gentle breeze bringing along some flavor of the ocean, Beibin Park provides the tourists -especially those who travel with children- with some space with laidback atmosphere. Local fishermen also dedicate themselves to beautify the environment by growing flowers and plants in the park. Thanks to their effort, Beibin Park has become a characteristic attraction.

P 🛉

17

easonal landscapes of the mountains and the sea Chaoyang National Path

Chaoyang National Path is located on the hill of Guishan on the south side of Chaoyang Neighborhood in Nao'ao Village. The path is 2.2 kilometers in length. The landscapes there differ according to the season. The path commands a beautiful view of sunset on the ocean. An abundance of indigenous plants, birds and tree frogs can be found there along the path; thus, it is an ideal place for environmental education. There are lookout points along the path that overlook magnificent ocean and mountain views and the idyllic countryside view. rlook the

Fenliaolin

Fenniaolin, Dong'ao, is located in a discrete, unique place, which looks like the ends of the Earth. Fenniaolin is a quiet fishing port in Wushibi. Its name originated from the pigeons that flock in the woods. A mesmerizing gravel be of Dong'ao Bay lies in front of Fenniaolin Fishing Port. With the view of verd, mountains and azure ocean water, and the gentle breeze that brushes throu your hair, Fenniaolin is the perfect place to have a lovely walk. In the water I a wide variety of fish, like precious parrotfish, groupers, nibblers and lembus rudderfish. For the anglers, it's the perfect place for rock fishing.

[Delicious moment] Fresh food sampling Nanning Fish Market

The Second Fishing Port of Nanfang'ao, also known as Neipi Fishing Port, is located next to Nanning Fish Market, which features mackerel, shark, mahi-mahi, swordfish and tuna, etc (especially mackerel and shark). When the fresh catch enters the port, many buyers are ready to bid. Many restaurants in the market offer to take your fish and prepare it for you. In this way, you will be able to enjoy the fresh seafood right away.



Fish balls

In the fishing village, you can find a corn of fresh seafood. Each kind is culinary p nong all the seafood products, the fish b nade with the best ingredients and are fla pouncy. With these characteristics, the fisl ne a tourist favorite

Rice cake

"Miaokou", or the squares in front of the temples in all over Taiwan, are always the center for local delicacies. Here in Su'ao, there is no exception. In Miaokou, Su'ao, you can find traditional rice cakes made of separate rice grains and are served with chopped braised pork and dried fish floss. are definitely worth trying.

Rice Noodle Soup The aroma of the black vinegar and soy sauce linge around Miaokou, Su'ao, and lures the tourists to its



source- the delicious rice noodle soup. Thick rice no in rich soup is strong but not too heavy. Recommen by the local people, this noodle shop is a must.

Top ten souvenirs Su'ao boasts a plethora of fresh produce: authentic mackerel cans, organic duck-farming rice, Nao'ao linden wood mushrooms gift boxes, 1021 house-shaped crispy popped rice gift boxes, Xiangqin Yokan treats, brown sugar cakes, Feichagn fish balls, mackerel bones, Su'ao fish-shaped clogs and ABC crayon kits are the top-ten souvenirs in Su'ao. Every one of these items is a great feature

of the town.















Coral Mazu Jinan Temple

10

The Mazu statue in Jinan Temple is more than 200 years old. The solemn atmosphere inside the temple inspires awe and restores inner peace. Nantian Temple, located on Sunan Highway near Nanfang'ao Fishing Port, was from a Chinese sailboat in the 19th century that took shelter in the area against the winter monsoon. According to the legend, the men on the sailboat decided to resettle the Mazu statue in a cave on land, and that Mazu statue has been protecting local fishermen ever since. In 2007, a coral trader dreamed of Mazu, and when he visited Jinan Temple, he realized that it was the scene from his

dream. Therefore, the man decided to use coral and gold to build an elaborate

solemn and affectionate-looking Mazu statue, highlighting the grand divinity of the Goddess, in the hope that Mazu could protect all her believers.

Gold Mazu. Jade Mazu Nantian Temple

17, Jiangxia Road, Yilan County 24°34'56.2"N, 121°51'50.7"E

12

*****|†

The villagers in Nanfang'ao make a living with fishing. The fishermen fight against the tides and bad weather on the raging sea. For better weather and better catch, many families worship Mazu at home; they hope that the fishermen can always come home safe with big catch. Nantian Temple, built in 1956, is the local religious center and also the spiritual sustenance for the In 1950, is the local religious center and also the spinitum subtrained with the fishermen. The golden statue of Mazu, donated by the believers, weighing 200 kilograms, has attracts many believers and tourists to the temple, and is one of the special features of Nantian Temple, along with the jade Mazu statue made of a huge rough rock in the temple and the five Mazu statues that came from the temple of the temple of the temple. Notice Tomple has been Meizhou. With these treasured statues sitting inside, Nantian Temple has been a popular temple full of believers at all time.

81, Jiangxia Road, Su'ao Township, Yilan County 24°35'18.7"N, 121°51'52.2"E [Traditional Religion]



munity; also they are able to recall the collective memory throu-imiweng, people make clogs out of the trees; in the woods, clog jailed, unable to flee." In 1998, a Clog Museum was establisher useum for detailed introduction, clog sampling and learning mor y and Baimi Community. From Tuesday to Friday 9:00-17:00.Saturdays, Sundays and n 174, Yongchun Road, Su'ao Township, Yilan County 24°35'01.7"N, 121°50'46.1"E



Denghui Liu started as a pastry shop that made unconventional local pastry. He invented an incredibly thin milk-flavored "ox-tongue-shaped pastry" The pastry is only 0.1 cm thick and has unique texture and taste. In 2000, the pastry was renamed "I-lan Cake". As the trend of reforming and opening factories to tourists became more and more popular, I-lan Cake Factory also constructed a path, giving the tourists a chance to learn about the manufacturing process of I-lan Cake, the evolution of the "ox-tongue-shaped pastry" and local I-lan culture.

369, Haishan West Road, Su'ao Township, Yilan County 20°36'57"N, 121°49'42.5"E P 谢 🛜

Ρ




Founded in 1990 as a crayon factory and a crayon workshop. Recently, the workshop also features body painting. Lucky-Art Workshop emphasizes that we should blend painting into our daily life because, in this way, the art industry will be upgraded. Recently, through the art creation at the workshop, the parents and the children can learn while playing. The colorful and fun interior design of Lucky-Art Workshop cheers everyone up and inspires them to discover fun in graffiti and painting; it's a characteristic place in Yilan for creative art to be born.

08:30-17:00 7, Dexing Sixth Road, Su'ao Towship, Yilan County (03)990-7101 24°37'52.2"N, 121°49'28.4"E

Nanfang'ao Culture ar T Sangang Iron Factory M

The prosperity of Nanfang'ao Fishing Port led to a great demand of ship repair ince the Japanese Colonial Era. Several iron factories were set up here in Vanfang'ao for that reason. Sangang Iron Factory was founded in 1962 in Vanfang'ao and was closed in 2004. It's the most historical ship repair factory in Nanfang'ao. Although the fishing port has lost its glamour and has changed Irrastically, Daqing Liao transformed the factory into "Sangang Iron Factory" and Nanfang'ao. Culture and History Studio" to save the factory because he didn't want his father's legacy to go demolished. On the first floor, the base unit of the old machinery is on display. On the second floor is a gallery of old photos. There is an art exhibition of local art and literature on the third floor. On the fourth floor sits in observatory that overlooks Nanfang'ao Port. In the old factory, one will learn the ledod of prosperity and success of the town in the past as well as the stories of plood and tears of the local people back in those days.

09:00-18:00 81, Yugang Road, Su'ao Township, Yilan County 24°34'57.9"N, 121°51'58.8"E



lity of the Taiwanese coral is excellent: its texture is delica color is rich and intact. Thus, Taiwanese coral is an indisp ce in the coral industry. Nanfang'ao is the distribution cente ese coral industry. During its prime, Nanfang'ao accommod ory. Therefore, he founded CCCB Coral Museum in memory of the orce and poperly compile its records at sperous coral industry and in the hope to preserve as more Nanfang'ao cor re as possible. CCCB Coral Museum has become a major local cultural ge because of its importance and achievements in coral carvings and the ally mature environmental awareness.

Every Monday, Thurday-Sunday, 09:00-12:00, 13:00-17:00 220, Nanan Road, Su'ao Township, Yilan County (03)996-3355 24°34'57.6"N, 121°51'50.5"E

Emergency Aid Automated External Defibrillator

Su'ao Town Hall Health Center, Su'ao Township, Yilan County Su'ao Station, Yilan-Transportation Branch, Taiwan Railways Administration Taiwan Railways Administration Su'ao New Station National Suao Marine & Fisheries Vocational High School No. 213 Sugang Road, Su'ao Township RSL Cold & Hot Springs Resort Suao Nanan Junior High School Wulaokeng Tourist Center Su'ao Cold Spring Park Nanfang'ao Tourist Center Su'ao Port Branch Office of Keelung Port, Taiwan International Ports Corporation, Ltd. County Suao Junior High School Su'ao TownshipLibrary Zhongyuan Market, Su'ao Township Su'ao Township Township Swimming Pool

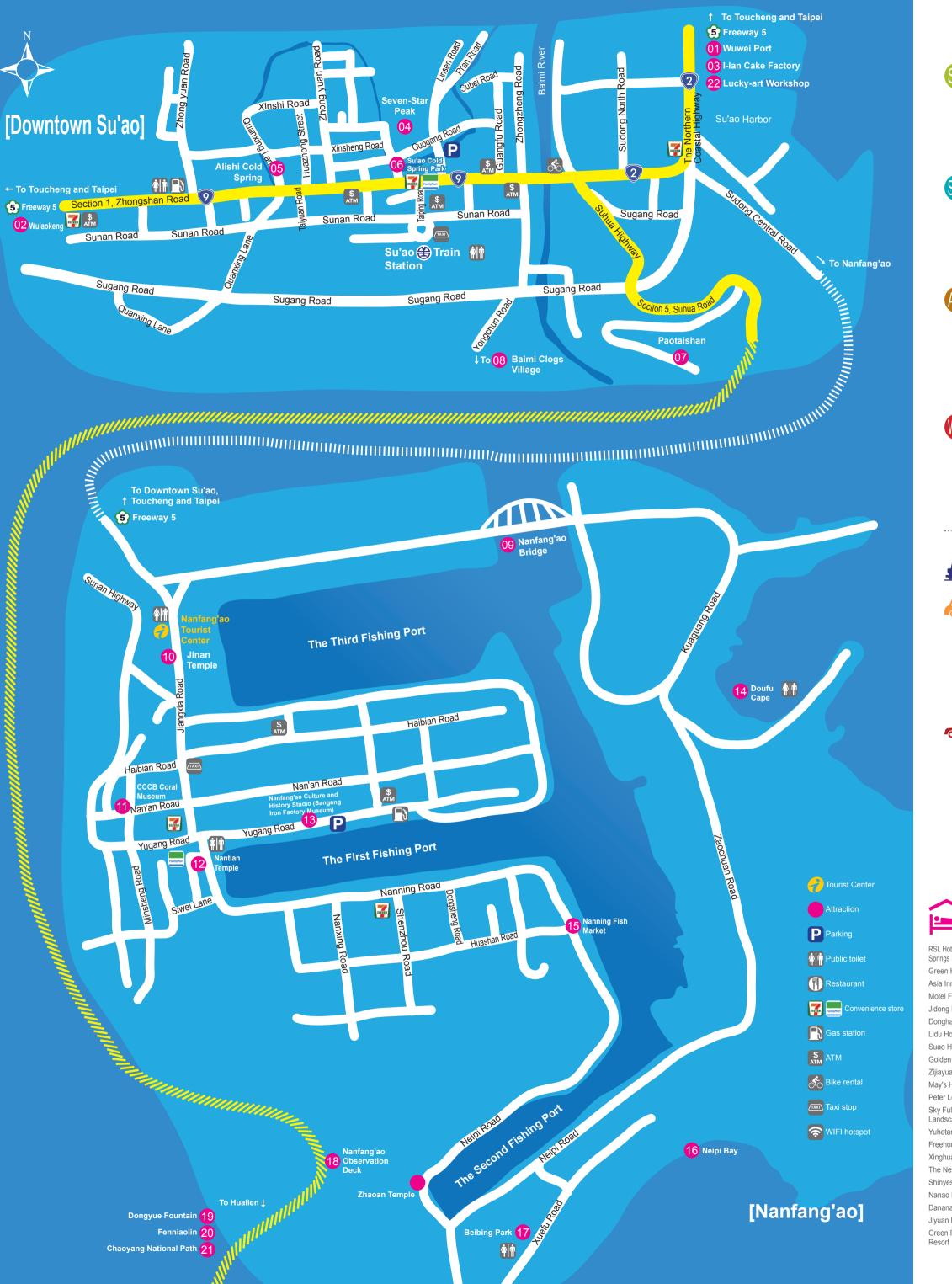
AED Locations of AED

Ρ

No. 215, Sugang Road, Su'ao Township No. 60, Zhicheng Road, Su'ao Township No. 1, Taiping Road, Su'ao Township

No. 238, Section 2, Zhongshan Road, Su'ao Township No. 301, Zhongyuan Road, Su'ao Township No. 117, Xuefu Road, Su'ao Township No. 75, Wulaokeng Road, Su'ao Township No. 6-4, Lengquan Road, Su'ao Township No. 85, Jiangxia Road, Su'ao Township No. 1, Gangqu, Su'ao Township

No. 1, Section 2, Zhongshan Road, Su'ao Township No. 6, Yucai Road, Su'ao Township No. 17, Jiangxia Road, Su'ao Township No. 57, Sheng'ai Road, Su'ao Township





[Go	entle. Smooth.
Pe	aceful]
Spr. App Gre coa	reciate the green. en nature - a combination of mountains, sts, capes and bays
Wulaok Wuwei	eng
Nanfang	'ao Harbor 'ao Bridge
Sum. Fee Col more	l the coolness d spring and breeze - refreshing ments in the water parks
Seven-S	itar Peak
Souven Paotais Baimi c	irs han
Aul. Brig	e the delicacy. ght blue beautiful bays - home for the ckerels
	'ao Mackerel
Food sa Nanning Doufu C Neipi Ba Beibin P	ys
Fisl	rel through the history hermen's life - cultural richness and ching stories
Nantian T	emple, Jinan Temple
Wuwei F	Port o Culture and History
Studio (Sa Museum)	angang Iron Factory
Nantang	'ao Fishing Port
T THE R	By train: Take the train to "Su'ao Station" or "Su'ao New Station" on the Eastern Main Line.
	By Bus:
• • 1 2	route) from Yuanshan MRT Station or Nangang
2	MRT Station in Taipei to Su'ao Stop or Nanfang'ao Stop. Take Kamalan Bus or Capital Bus (Taipei-
0	 Take Kamalan Bus or Capital Bus (Taipei- Luodong route) to Luodong Stop and take the bus shuttles or the local buses in Ilan.
	By car:
0 0 1	 Via Freeway 5: Take Freeway 1 (Zhongshan Highway) to Xizhi Interchange or take Freeway 3 (Second Northern Freeway) to Nangang Interchange. Then take Freeway 5 (Weishui
	Chiang Memorial Freeway). Go through Hsuehshan Tunnel and get off at Su'ao Interchange. Drive along Provincial Highway 9
2	
3	highway from Taipei, drive to Su'ao via Ilan and Luodong. . Via Provincial Highway 2: From Taipei, take
	North-Eastern Coastal Highway (Provincial Highway 2) and go southbound to Su'ao.
	timate Hotels and B&Bs
RSL Hot Springs and	
Springs Resort Su'ao Green HAS B&B	County No. 91-1, Wulaokeng Road, Su'ao Township, Yilan County (03)995-1366
Asia Inn Motel Fabulous	No. 18, Sunan Road, Su'ao Township, Yilan County (03)996-4085 No. 35, Zhongzheng Road, Su'ao Township, Yilan County (03)996-7177
Jidong Hotel Donghaifeng Hotel	No. 150, Section 3, Suhua Road, Su'ao Township, Yilan County (03)998-6164 No. 190, Section 3, Suhua Road, Su'ao Township, Yilan County (03)998-6336
Lidu Hotel	No. 2-63, 2-65, Sudong North Road, Su'ao Township, Yilan County (03)996-8068
Suao Hotel Golden China Hote	6F-7F, No.7, Sudong Central Road, Su'ao Township, Yilan County (03)996-5181~2 I No. 1, Lengquan Road, Su'ao Township, Yilan County (03)996-2526
Zijiayuan Hotel May's Home B&B	No. 6, Linsen Road, Su'ao Township, Yilan County(03)996-2367No. 7, Lane 82, Longen Road, Su'ao Township, Yilan County(03)990-7597
Peter Lee's House Sky Full of Stars	No. 116, Wulaokeng Road, Su'ao Township, Yilan County (03)990-9869 No. 12, Wulaokeng Road, Su'ao Township, Yilan (03)959-6266
Landscape B&B	County
Yuhetang B&B Freehouse B&B	No. 92, Wulaokeng Road, Su'ao Township, Yilan County (03)995-5561 No. 48-2, Lengen Road, Su'ao Township, Yilan County (03)990-1226
Xinghua Hotel The New Days Hote	No. 13, Sunan Road, Su'ao Township, Yilan County (03)996-2581 el No. 53, Jiangxia Road, Su'ao Township, Yilan County (03)996-2531
Shinyes Motel Nanao B&B	No. 2-15, Sudong North Road, Su'ao Township, Yilan County (03)995-2345 No. 426, Section 2, Suhua Road, Su'ao Township, Yilan County (03)998-1188

Dananao B&B

Jiyuan B&B

Resort

No. 38-1, Datong Road, Su'ao Township, Yilan County

No. 324, Fude Road, Su'ao Township, Yilan County

Green Palace Holiday No. 8, Lane 366, Fude Road, Su'ao Township, Yilan County (03)990-3300

(0937)157-122

(03)990-1138